

G-4610 Beecher Road Flint, MI 48532 Phone (810) 732-7870 Fax (810) 732-9773 www.gcdcwws.com

OFFICE USE ONLY

Date Issued

Expiration Date

Permit Number

File Number

**This does not constitute as the permit.

RESIDENTIAL SOIL EROSION & SEDIMENTATION CONTROL PERMIT APPLICATION

1. **APPLICANT** (The Designated Agent shall complete this section unless the work is being performed by the Landowner*)

Landowner	NAME:		EMAIL:
ADDRESS:			
CITY:	STATE:	ZIP:	PHONE:

2. LOCATION

SECTION	Township -	Т	_N		☐ CITY ☐ TOWNSHIP	PROPERTY TAX ID #
	Range -	R	_E			
SUBDIVISION:			LOT	#	STREET ADDRESS:	

3. PROPOSED EARTH CHANGE

Project Type: Residential 🔲 Industrial 🗌	Multi-Family 🗌 🛛 Land E	Balancing 🗌 Commercial 🗌
Describe Project		Size of Earth Change (Acres, Linear feet or square feet)
Name of and distance to nearest Lake, Stream, or Drain	Date Project to start	Date Project to be complete

4. SOIL EROSION AND SEDIMENTATION CONTROL PLAN (Refer to Rule 323.1703 of Part 91)

	Estimated Cost of Erosion and Sedimentation	on Control
Note: Two complete set of plans must		
be provided prior to issuance of a permit. Submit one copy for review.	Plan Preparer's Name	Phone #

5. PARTIES RESPONSIBLE FOR EARTH CHANGE

Name of Landowner (if not provided in	Name of Landowner (if not provided in Box. 1 above)				ress			
Email:								
City	State	Zip			Ph	ione #		
				-				
Name of Individual "On Site" Respons	ible for Earth Cha	nge		Con	npany	Name		
		-						
Email:								
Address	City		State		Zip		Phone	

6. **PERFORMANCE DEPOSIT** (If required by the permitting agency)

Amount Required \$:	· · · · ·		~ *	
Name of Surety Company:				
Address	City	State	Zip	Phone

Note: If an individual homeowner/landowner (owning not more than 2 lots) is undertaking an earth change on their residential property or single family lot, a security may be required at the discretion of GCDC-WWS. If no security is required, the homeowner/landowner shall provide written authorization allowing GCDC-WWS to enter onto their property and perform any necessary work to gain Part 91 compliance in the event the site is in noncompliance. The homeowner/landowner must also acknowledge in writing that a lien will be placed on their property for the cost of the work done by GCDC-WWS.

When a contractor is performing the work, a security is required in the amount of \$3,000.00 per acre/or part of, shall be posted and retained until such time as the SESC permit is considered closed by GCDC-WWS.

7. NOTICE TO APPLICANT

I understand that if a soil erosion and sedimentation control permit OR a waiver of a soil erosion and sedimentation control permit is issued, the above-mentioned property is not exempt from enforcement procedures under Part 91, of Act No. 451 of the Public Acts of 1994, as amended, being MCL § 324.32501 *et. seq.*

I hereby acknowledge that if a soil erosion and sedimentation control permit OR a waiver of a soil erosion and sedimentation control permit is issued, I hereby voluntarily grant the employees of the Genesee County Drain Commissioner's Office, Division of Water and Waste Services, or their designated agents permission to enter onto my property as set forth herein to ensure that the project conforms to the reason stated above as to why the proposed project qualifies for a soil erosion and sedimentation permit waiver. I further understand that if I revoke my consent for the employees of the Genesee County Drain Commissioner's Office, Division of Water and Waste Services, or their designated agents to enter onto the property set forth herein, the permit waiver is automatically revoked, I will need to resubmit a new soil erosion and sedimentation or waiver certification, and I must cease all earth moving activities on the property.

I further understand that if I continue to perform earth moving activities on the property after revoking my consent for the employees of the Genesee County Drain Commissioner's Office, Division of Water and Waste Services, or their designated agents to enter onto the property set forth herein, I may be subject to one or more of the enforcement procedures set forth in Part 91 of Act No. 451 of the Public Acts of 1994, as amended, and the administrative rules promulgated thereunder, including, but not limited to, being issued a civil infraction citation, having an injunction issued to prevent any further earth moving activities on the aforementioned property, the right of the Genesee County Drain Commissioner's Office, Division of Water and Waste Services or its agents to enter onto my property to install soil erosion and sedimentation control procedures and lien the property for all costs associated with installing the soil erosion and sedimentation control procedures, and/or the forfeiture of any security submitted in the amount required to bring the property into compliance with Part 91 of Act No. 451 of the Public Acts of 1994, as amended.

I hereby acknowledge that the information contained herein is truthful and accurate to the best of my knowledge. I understand that if I knowingly make any false statement in this application it may result in a civil fine of not more than \$10,000.00 per day for each violation.

I (we) affirm that the above information is accurate and that I (we) will conduct the above-described earth change in accordance with Part 91, Soil Erosion and Sedimentation Control, of the Natural Resource and Environmental Protection Act, 1994 PA 451, as amended, applicable local ordinances, and the documents accompanying this application.

application		
Landowner's Signature	Print Name	Date
Designated Agent's Signature*	Print Name	Date

• Designated agent must have a written statement from landowner authorizing him/her to secure a permit in the landowner's name.

OFFICE USE ONLY

Genesee County Drain Commissioner Division of Water and Waste Services Residential Soil Erosion and Sedimentation Control Plan Submittal Checklist

All SESC plans submitted to this office shall at a minimum be accompanied by the following information.

- 1. _____ Soil Erosion and Sedimentation Control application review fee. Fee schedule is listed below. Checks shall be payable to the Genesee County Drain Commissioner's Office. Application Review Fee Single Family Residential: \$ 35.00
- 2. <u>Legal description, tax I.D. number and/or survey of site.</u>
- 3. ____ A SESC site plan (scale of not more than 1"=200' on 24"x36"sheets) of the property with the items below clearly labeled :(Residential can be submitted on letter or legal paper)
 - A. ____Name and address of Applicant. Name and address of landowner.
 - B. <u>Project Name, location, proximity to waters of the State (lake, stream, drain, wetlands) and (the 100 year floodplain contour for those waters for commercial applications only).</u>
 - C. <u>Location map</u>, NORTH arrow and drawing scale.
 - D. ___Limits of earth change delineated and clearly labeled.
 - E. ___Existing and proposed contours. If unchanged so state.
 - F. ___Existing and proposed on-site and off-site (within drainage area of earth change) drainage and dewatering facilities including temporary dewatering shall be clearly labeled and identified.
 - G. ____ Predominant land features shall be labeled on the drawings. (Buildings, rivers, streams, etc.)
 - H. ____Existing on-site vegetation (type and location).
 - I. ____Soil stock pile locations.
 - J. ____Description of installation and location of all temporary and permanent erosion control measures, with measures clearly drafted and labeled with the (Michigan Unified Keying System and GCDC-WWS Specifications for commercial applications only).
 - K. <u>A program proposal for the continued maintenance of all permanent soil</u> erosion and sediment control measures that remain after project completion.

L. ____Person responsible for continued maintenance once permit is closed

Name:	
Address:	
Phone #:	
Email address:	

- 4.____ A topographic map with the affected area clearly labeled.
- 5.____ Existing soils information, with project area clearly labeled. (Soils Map)
- 6.____ A completed Soil Erosion and Sedimentation Control application.
- 7.____ A completed construction and maintenance schedule including a plan for permanent stabilization.
- 8.____ A copy of any submitted EGLE permit applications (as applicable) required for completing earthwork within the boundaries of waters of the state.
- 9. <u>A copy of sedimentation basin capacity calculation for sites that require sedimentation</u> basins. (This may not be required for Residential Properties)

I hereby certify that the above information has been provided with the submitted plans.

Name of Party Preparing Checklist:		
E-mail address of Party Preparing Checklist: _		
Signature:	Date:	

Note: It is necessary to submit only <u>one</u> set of plans for review

SESC CONSTRUCTION AND MAINTENANCE SCHEDULE

Project Name:_

Anticipated Start Date:____

Anticipated End Date:_____

Construction Schedule

Construction Sequence	Jan	Feb	Mar	Apr	May	Jun	Jul	Aug	Sep	Oct	Nov	Dec	Notes
Temporary SESC Measures							1		[[
Building Demolition													
Strip and Stockpile													
Rough Grading													
Underground Utilities													
Road Installation													
Building Construction													
Permanent SESC Measures													
Final Grade													
Landscaping													

Maintenance Schedule

Maintenance Sequence	Jan	Feb	Mar	Apr	May	Jun	Jul	Aug	Sep	Oct	Nov	Dec	Notes
Street Sweeping													
Silt Fencing													
Maintain Buffer Strips													
Inlet Structures													
Seeding and Mulch													
Sediment Basins													
Rip-Rap													
Remove Temporary Measures													

Seeding and Planting Schedule

Temporary: (Refer to Tables 4 & 6 in MDEQ "Guidelines for Vegetative Erosion control" included with this packet)

Area on Plan	Mix #	Common Name	Natural Drainage Class Suitability	Suitable Uses	Rate lb/acre

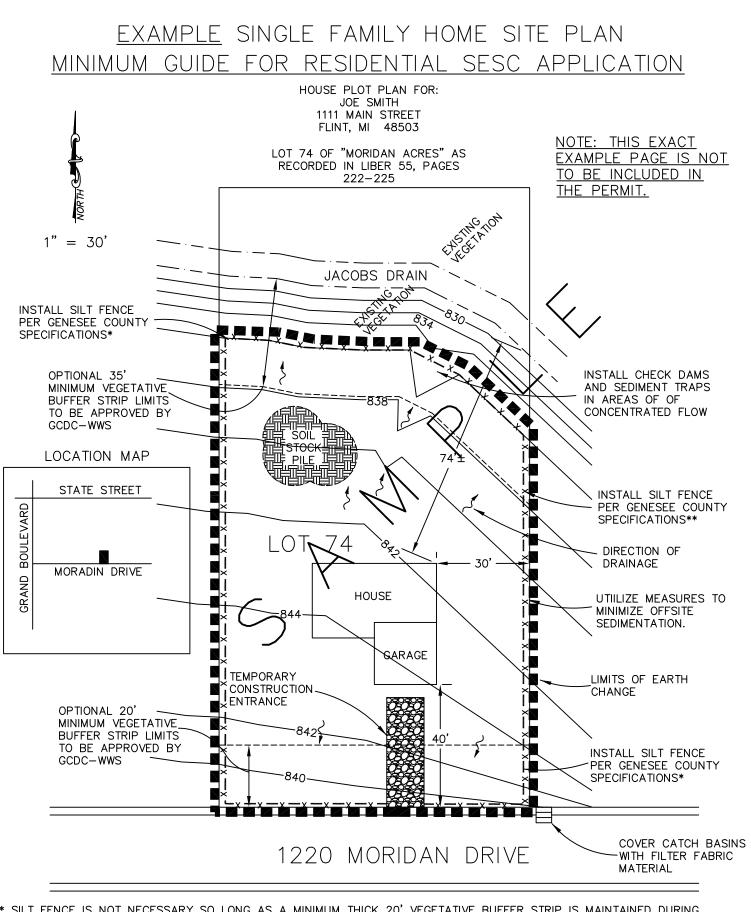
Permanent: (Refer to Tables 4 & 6 in MDEQ "Guidelines for Vegetative Erosion control" included with this packet)

Area on Plan	Mix #	Common Name	Natural Drainage Class Suitability	Suitable Uses	Rate lb/acre

Trees and Shrubs: (Refer to Table 7 in MDEQ "Guidelines for Vegetative Erosion control" included with this packet)

Area on Plan	Quantity	Common Name	Scientific Name	Drainage Class	Notes

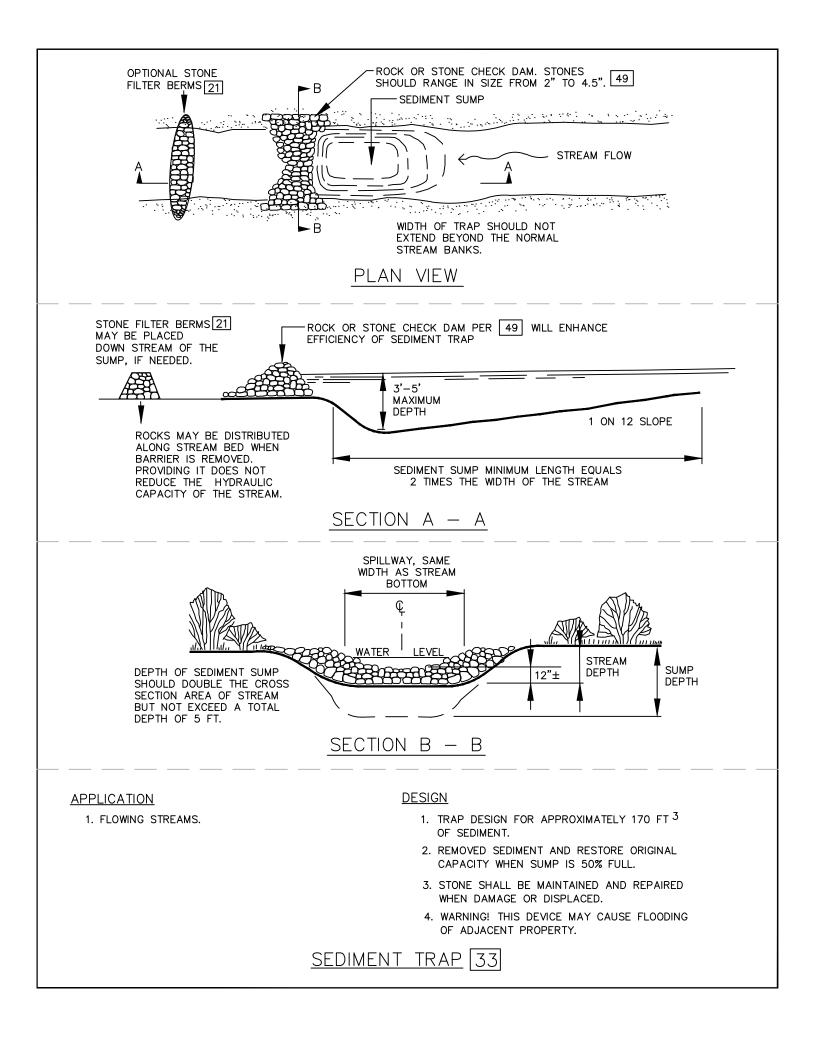
Revised 5/24/17

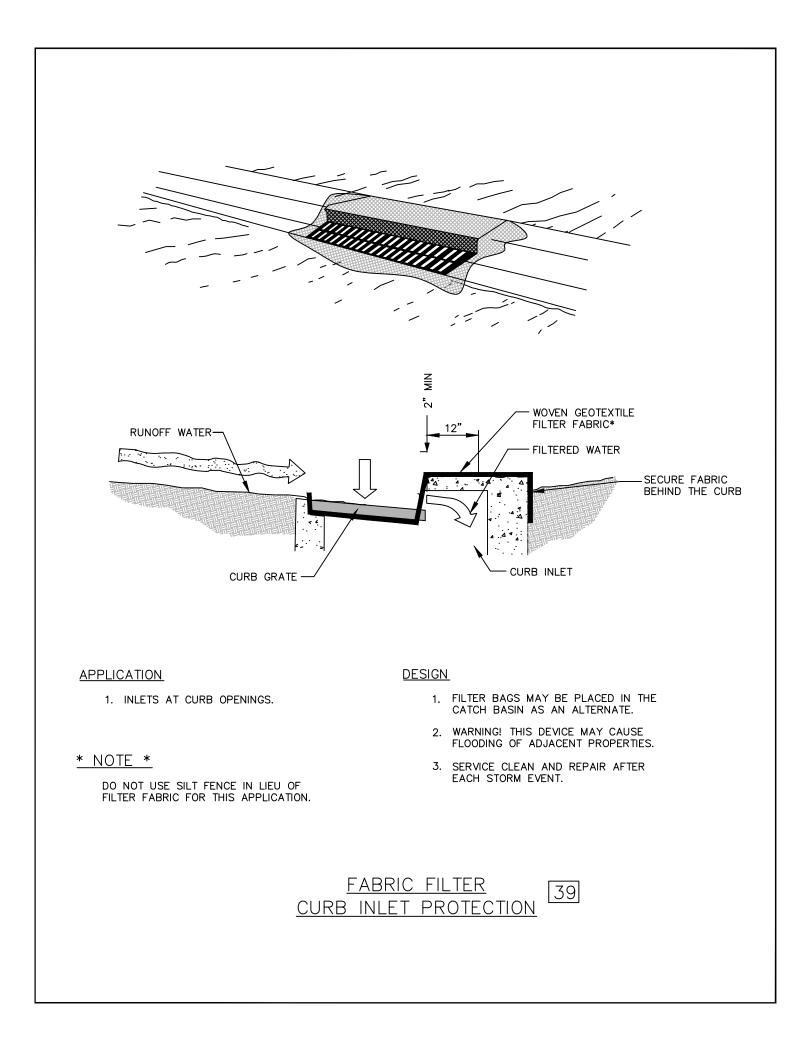


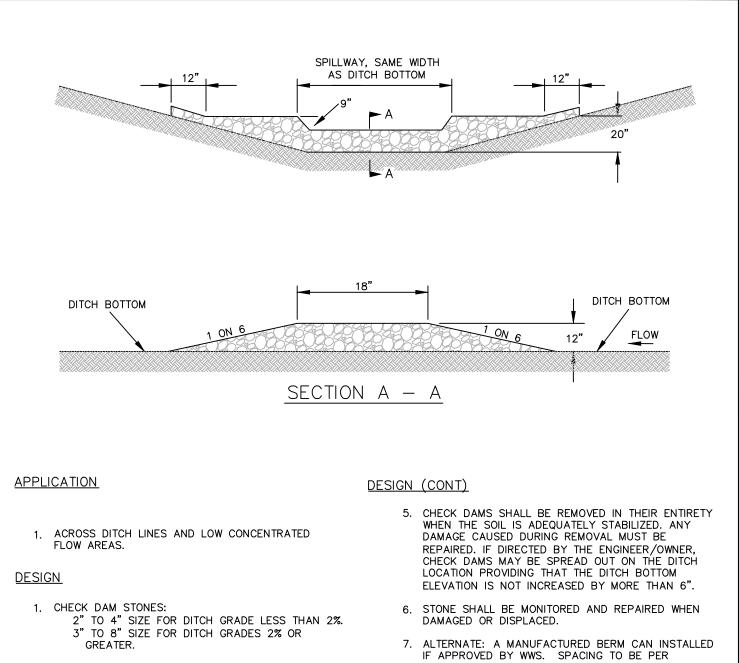
* SILT FENCE IS NOT NECESSARY SO LONG AS A MINIMUM THICK 20' VEGETATIVE BUFFER STRIP IS MAINTAINED DURING CONSTRUCTION.

** SILT FENCE IS NOT NECESSARY SO LONG AS A MINIMUM THICK 35' VEGETATIVE BUFFER STRIP IS MAINTAINED ALONG ALL WATERS OF THE STATE DURING CONSTRUCTION.

NOTE: THE WIDTH OF THE VEGETATIVE BUFFER STRIPS WILL BE MODIFIED PER ON-SITE CONDITIONS AND BE APPROVED BY GCDC-WWS.



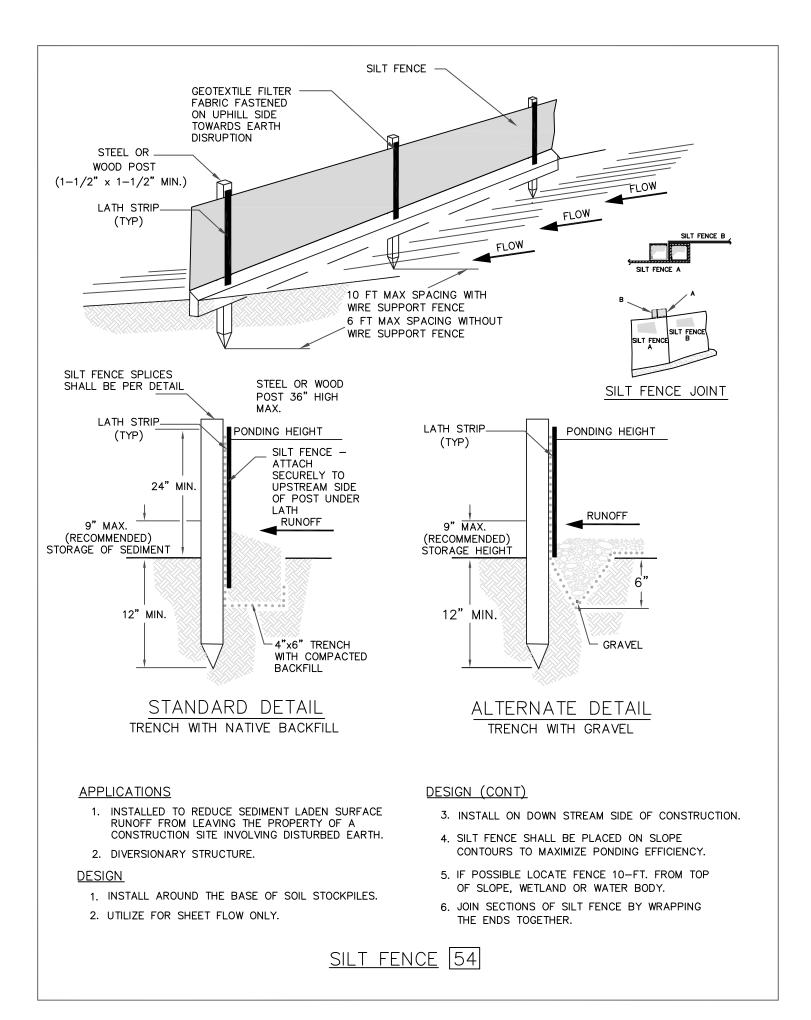


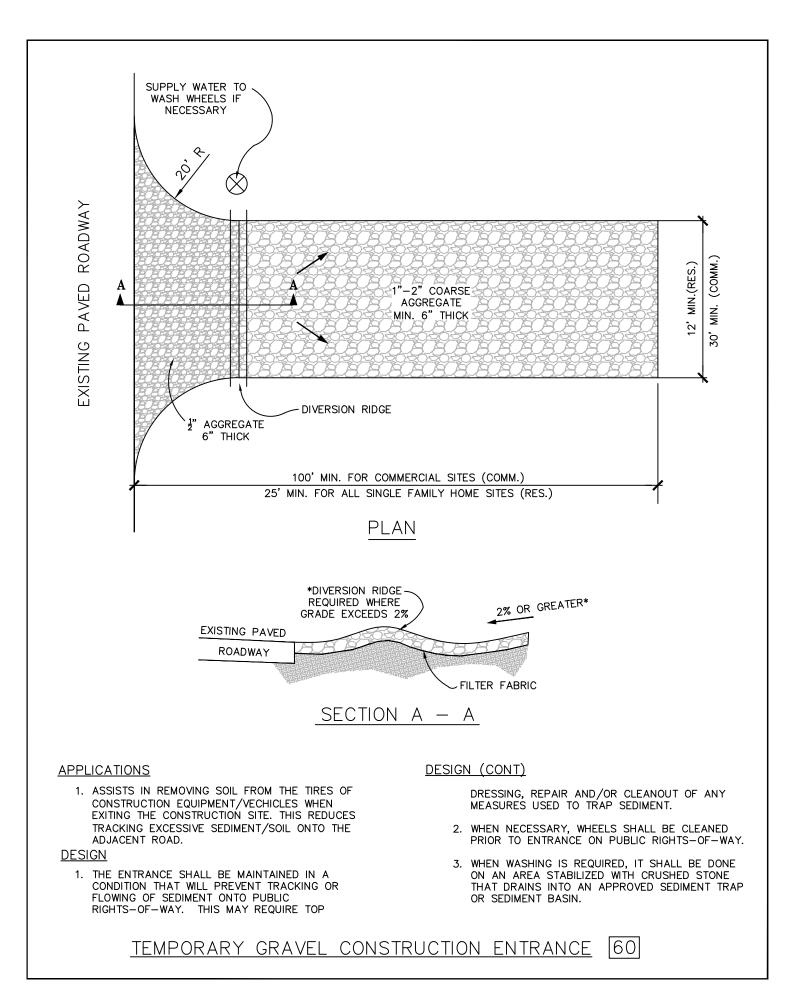


- 2. APPROXIMATELY 90% OF STONE SIZE SHALL BE BETWEEN THE RANGES INDICATED. NO STONES GREATER THAN 8" SHALL BE ALLOWED.
- 3. SEDIMENT TRAPS MAY BE INSTALLED IMMEDIATELY UP SLOPE TO INCREASE ABILITY TO COLLECT SEDIMENT.
- 4. IF MULTIPLE CHECK DAMS ARE USED, THE GENERAL GUIDE TO SPACING IS THAT THE CREST OF THE DOWN SLOPE CHECK DAM SHOULD EQUAL THE ELEVATION OF THE TOE OF THE UP SLOPE CHECK DAM.
- MANUFACTURER'S RECOMMENDATION. 8. WARNING THIS DEVICE MAY CAUSE FLOODING OF

ADJACENT PROPERTY.

CHECK DAM 49





SECURITY ACKNOWLEDGEMENT FORM

In the event that the security required to be paid to obtain an SESC permit and the security is paid in cash, the Landowner and the Designated Agent acknowledge that the cash security will not be returned to the Applicant until the site is considered stabilized. The cash security will be sent to the Applicant that is listed on the Residential Soil Erosion & Sedimentation Control Permit Application.

Acknowledged by Designated Agent:

Acknowledged by Landowner:

Printed Name:

Printed Name

Date Signed by Designated Agent:

Date Signed by Landowner: